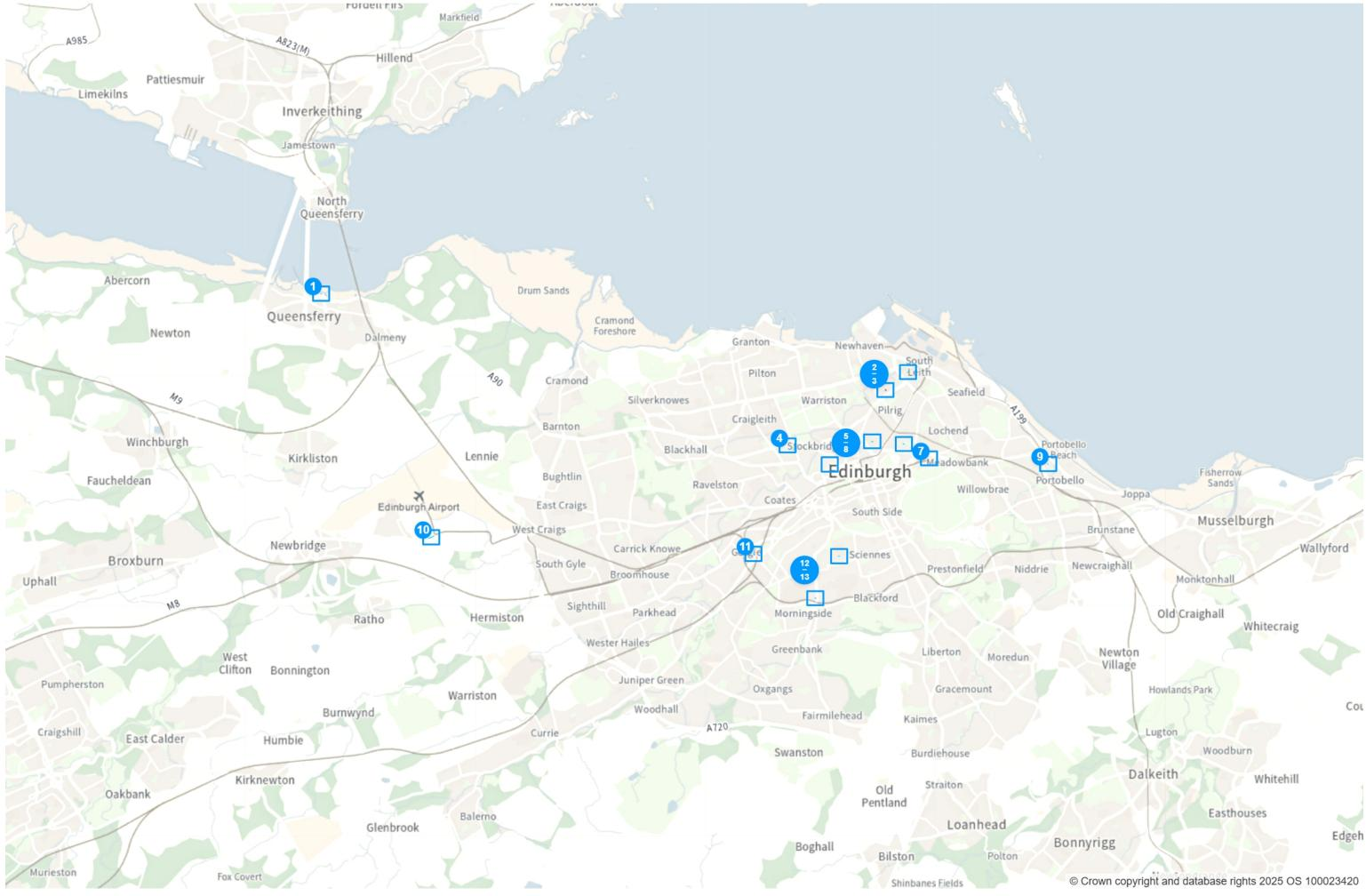
#### Edinburgh City: TRO/24/17



# **Static Order Guide**

# Map page indicator

Shows current map number against total and indicates if the legend is split over multiple pages eg. 2a, 2b, 2c

# Change type

Indicates whether restrictions have been Added, Modified or Removed

# **Coloured spots**

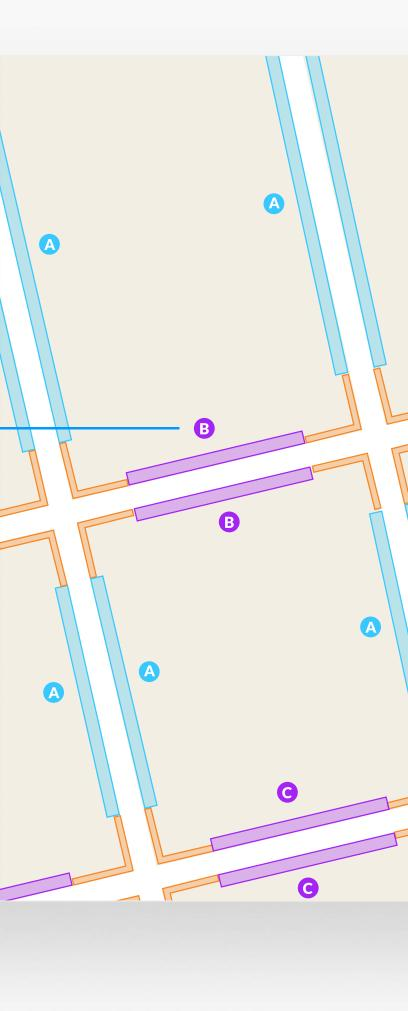
Restrictions with different attributes are marked with a lettered spot

# **Restriction icons**

✤ Min sta	У	<ul> <li>Max stay</li> </ul>	$\Diamond$	No return	()	Tariff hours
▶ Up to	卧	Fuel surcharg	ge	E Event da	ıy (	i) Emissions pricing

# **Restriction durations**

Where no months or days are specified, restrictions apply all year and all week





🕒 Map 1 of 13 🏥 Made 26/05/25

#### ADDED

Electric vehicle recharging point

🔺 At all times 🛛 🛇 4h





#### NW 312650.554, 678658.369 SE 313033.652, 678309.885

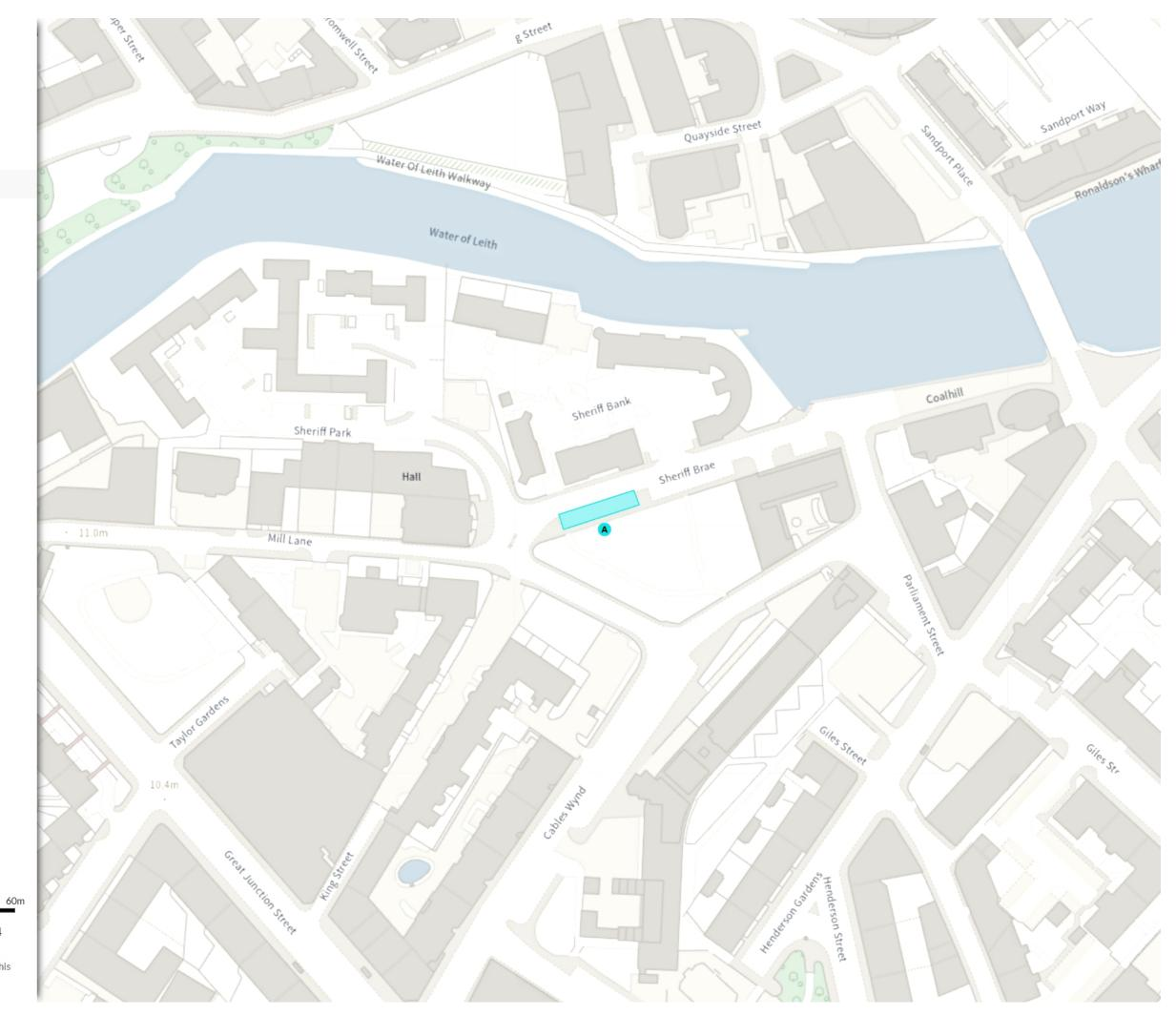


🕒 Map 2 of 13 🏥 Made 26/05/25

#### MODIFIED

Electric vehicle recharging point

🔺 At all times 🛛 🛇 4h



Scale: 1:1250 0 20 40 60

#### NW 326602.145, 676532.551 SE 326986.527, 676185.174



🕒 Map 3 of 13 🏥 Made 26/05/25

#### ADDED

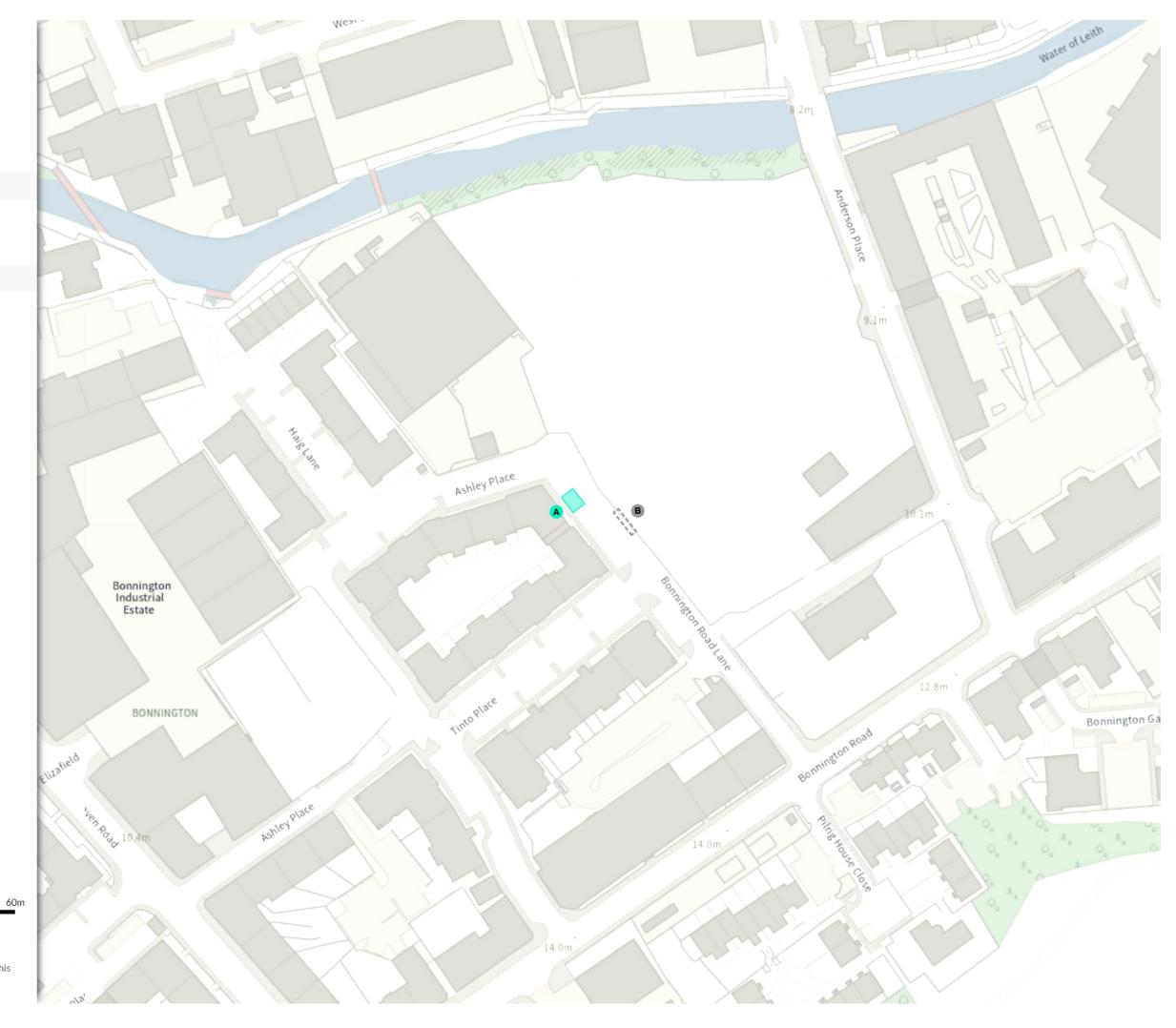
#### Car club parking place

At all times

#### REMOVED

Car club parking place

At all times





#### NW 326058.34, 676113.118 SE 326442.718, 675765.658



🕒 Map 4 of 13 🏥 Made 26/05/25

#### MODIFIED

#### Electric vehicle recharging point

<mark>⊘ 4</mark>h

🔺 At all times





#### NW 323699.389, 674838.026 SE 324083.699, 674490.252



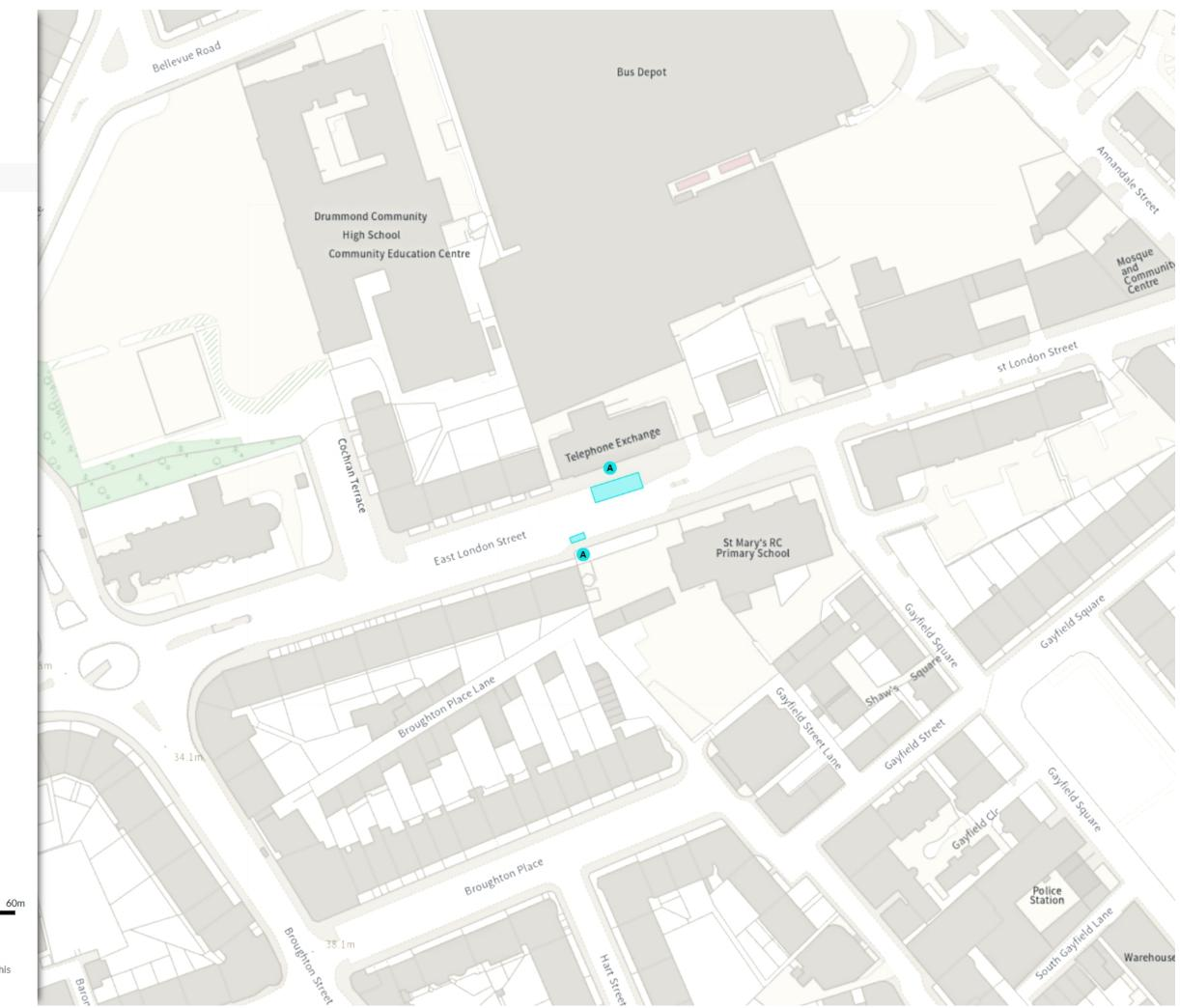
🕒 Map 5 of 13 🏥 Made 26/05/25

#### MODIFIED

Electric vehicle recharging point

<mark>⊘ 4</mark>h

🔺 At all times





#### NW 325724.613, 674898.25 SE 326109.076, 674550.664



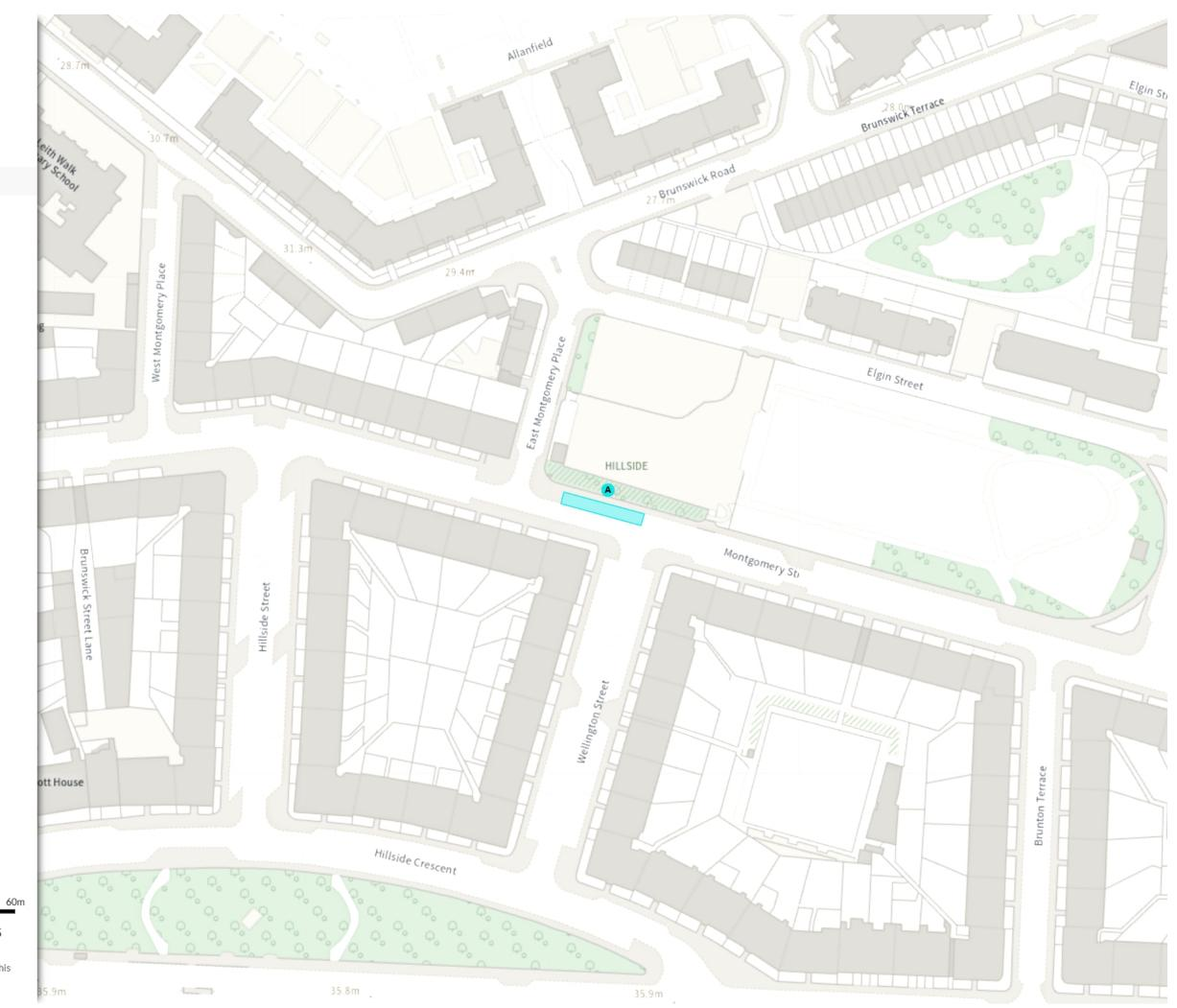
🕒 Map 6 of 13 🏥 Made 26/05/25

#### MODIFIED

Electric vehicle recharging point

<mark>⊘ 4</mark>h

🔺 At all times

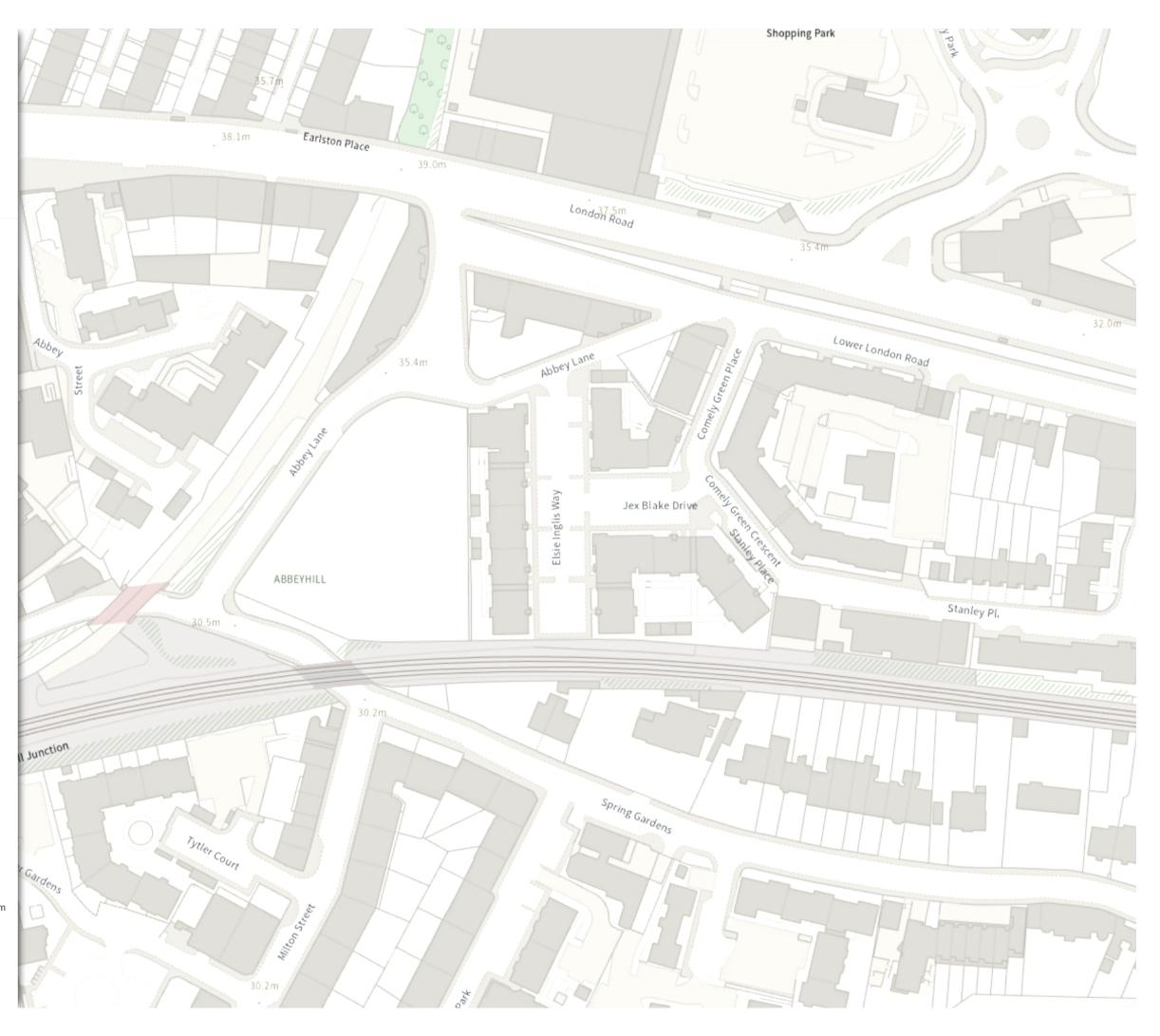




#### NW 326475.708, 674823.527 SE 326860.237, 674476.005



- 🕒 Map 7 of 13 🏥 Made 26/05/25
- (i) Full tariff info in supporting order documentation
- Event day hours in operation





#### NW 327076.564, 674470.668 SE 327461.172, 674123.172

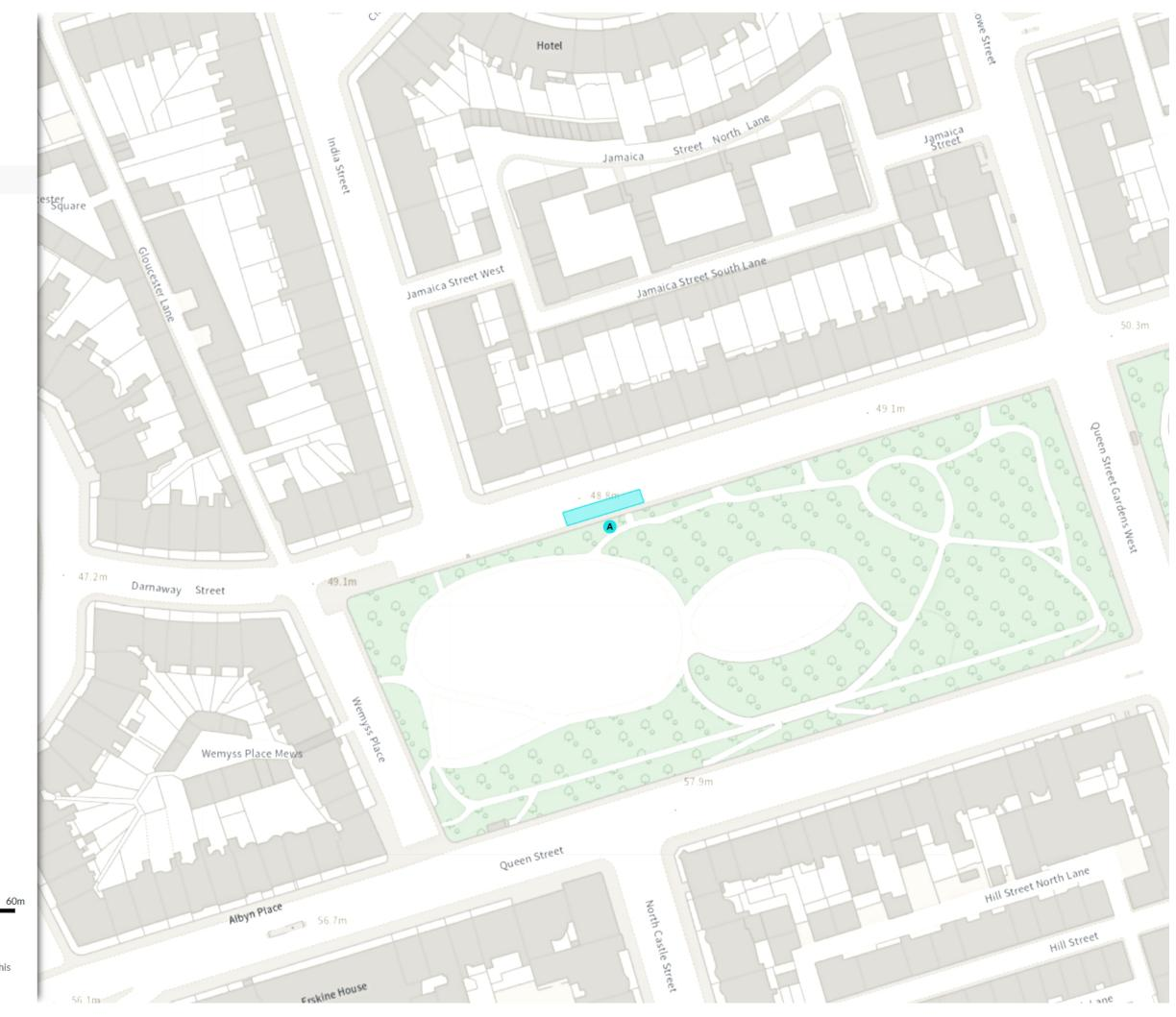


🕒 Map 8 of 13 🏥 Made 26/05/25

#### MODIFIED

Electric vehicle recharging point

🔺 At all times 🛛 🛇 4h



Scale: 1:1250 <u>20 40 60</u> NW 324701.7, 674368.919 SE 325086.132, 674021.199

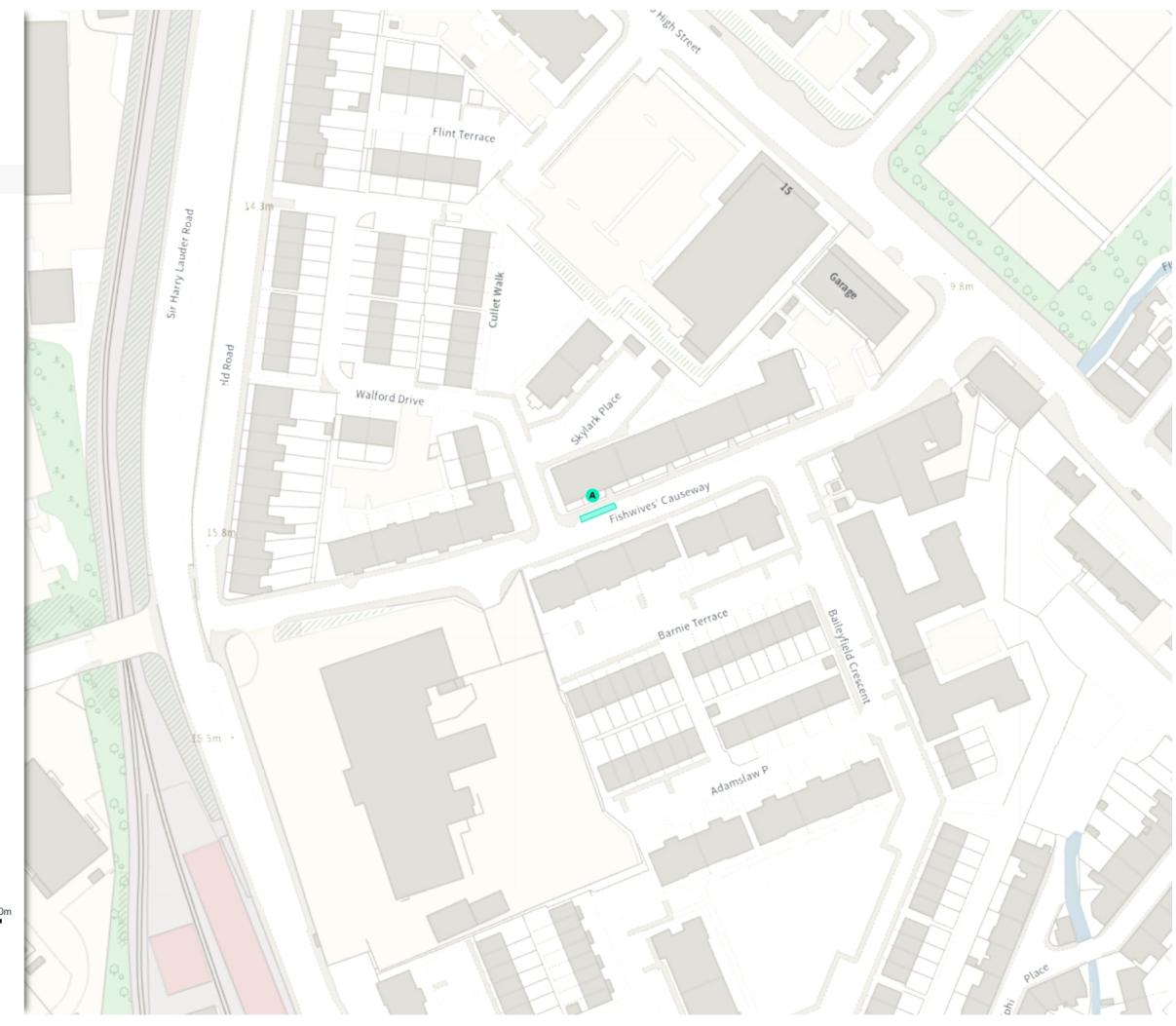


🕒 Map 9 of 13 🏥 Made 26/05/25

ADDED

Car club parking place

At all times



Scale: 1:1250 0 20 40 60m

**NW** 329907.456, 674289.974 **SE** 330292.302, 673942.722



🕒 Map 10 of 13 🏥 Made 26/05/25

#### ADDED

Electric vehicle recharging point

<mark>⊘ 4</mark>h

At all times





#### NW 315164.05, 672813.343 SE 315547.877, 672464.634



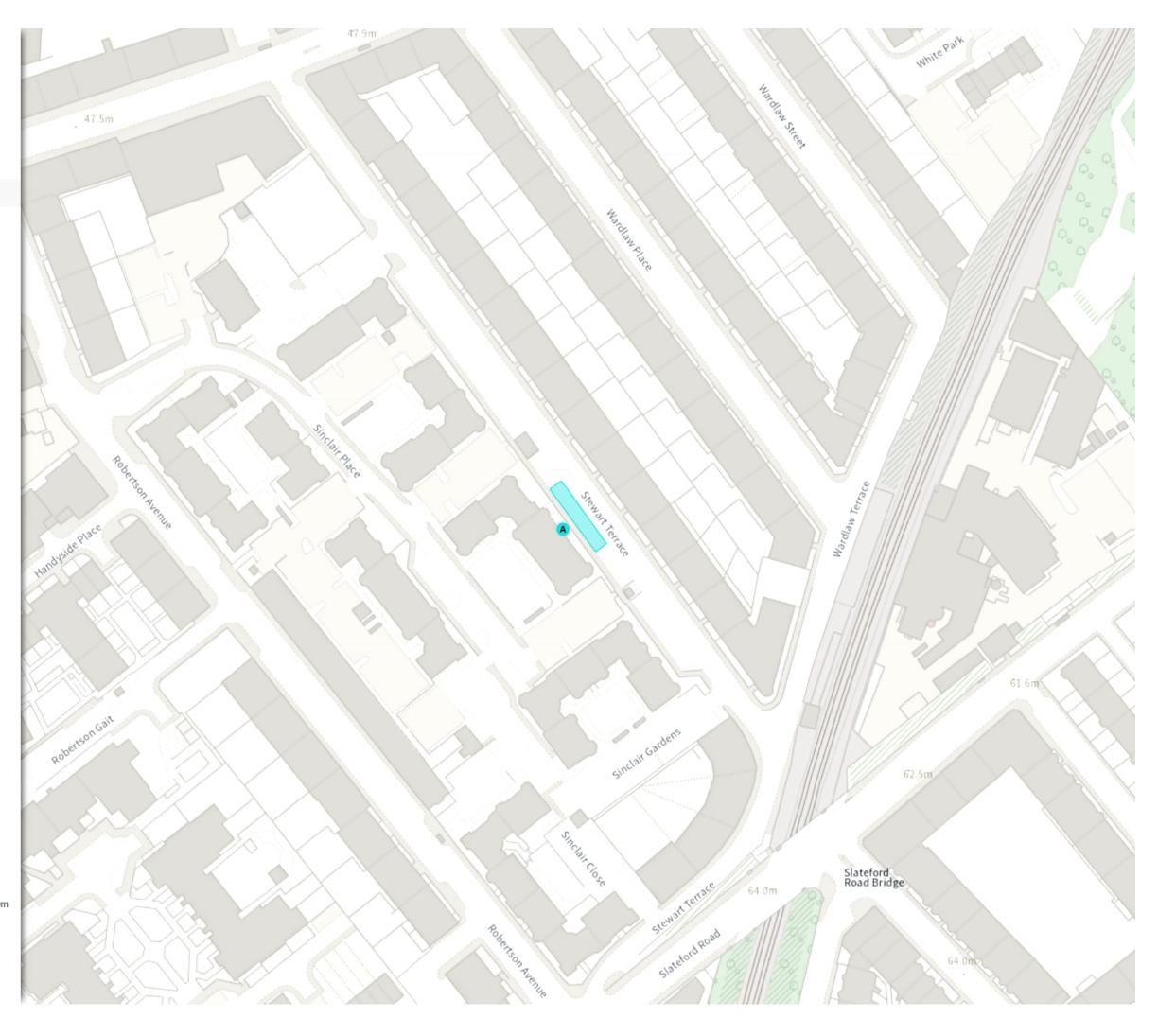
🕒 Map 11 of 13 🏥 Made 26/05/25

#### MODIFIED

Electric vehicle recharging point

<mark>⊘ 4</mark>h

🔺 At all times





#### NW 322846.821, 672272.382 SE 323231.298, 671924.33



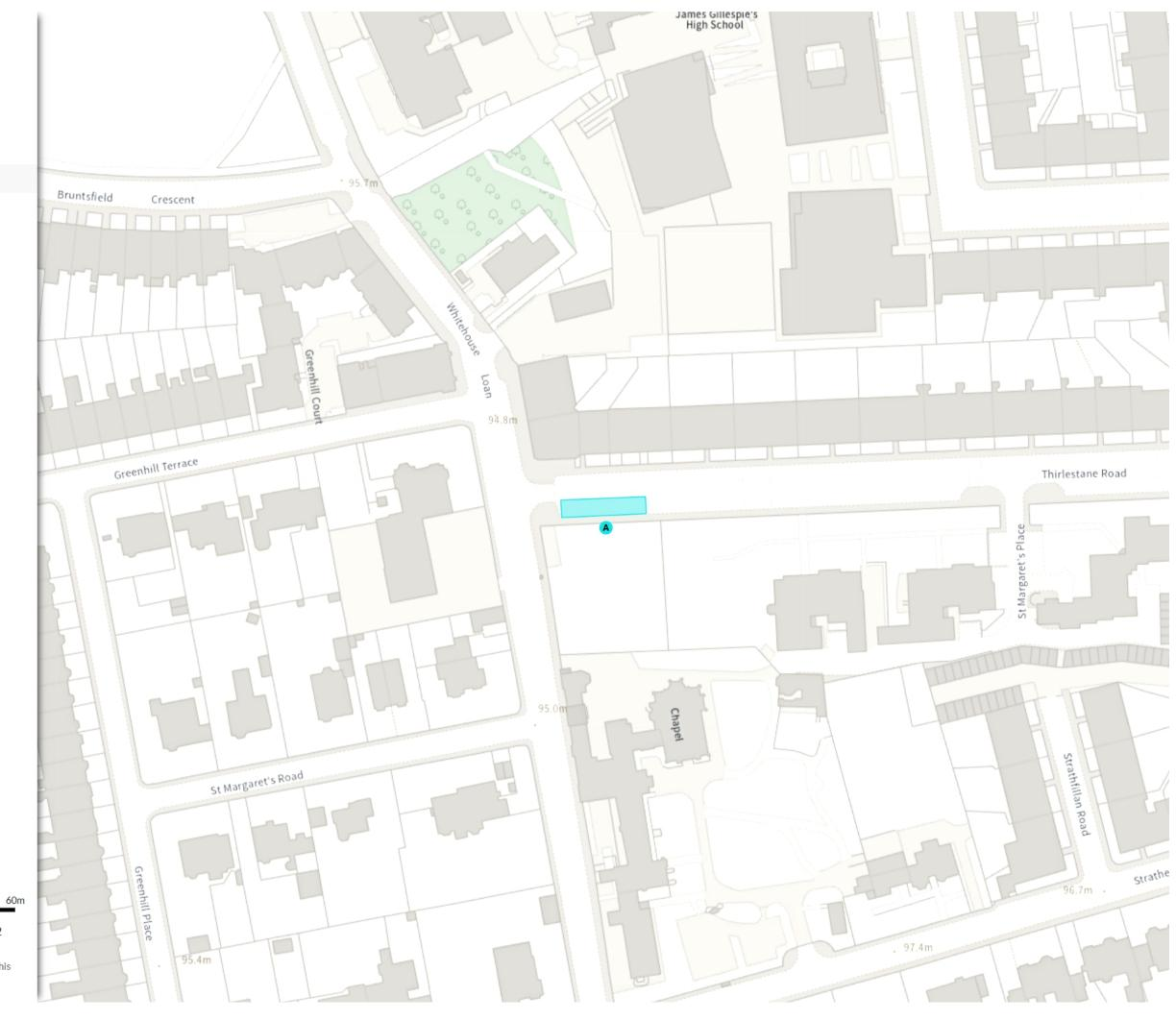
🕒 Map 12 of 13 🏥 Made 26/05/25

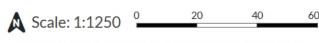
#### MODIFIED

Electric vehicle recharging point

<mark>⊘ 4</mark>h

🔺 At all times





#### NW 324885.236, 672182.216 SE 325269.881, 671834.342



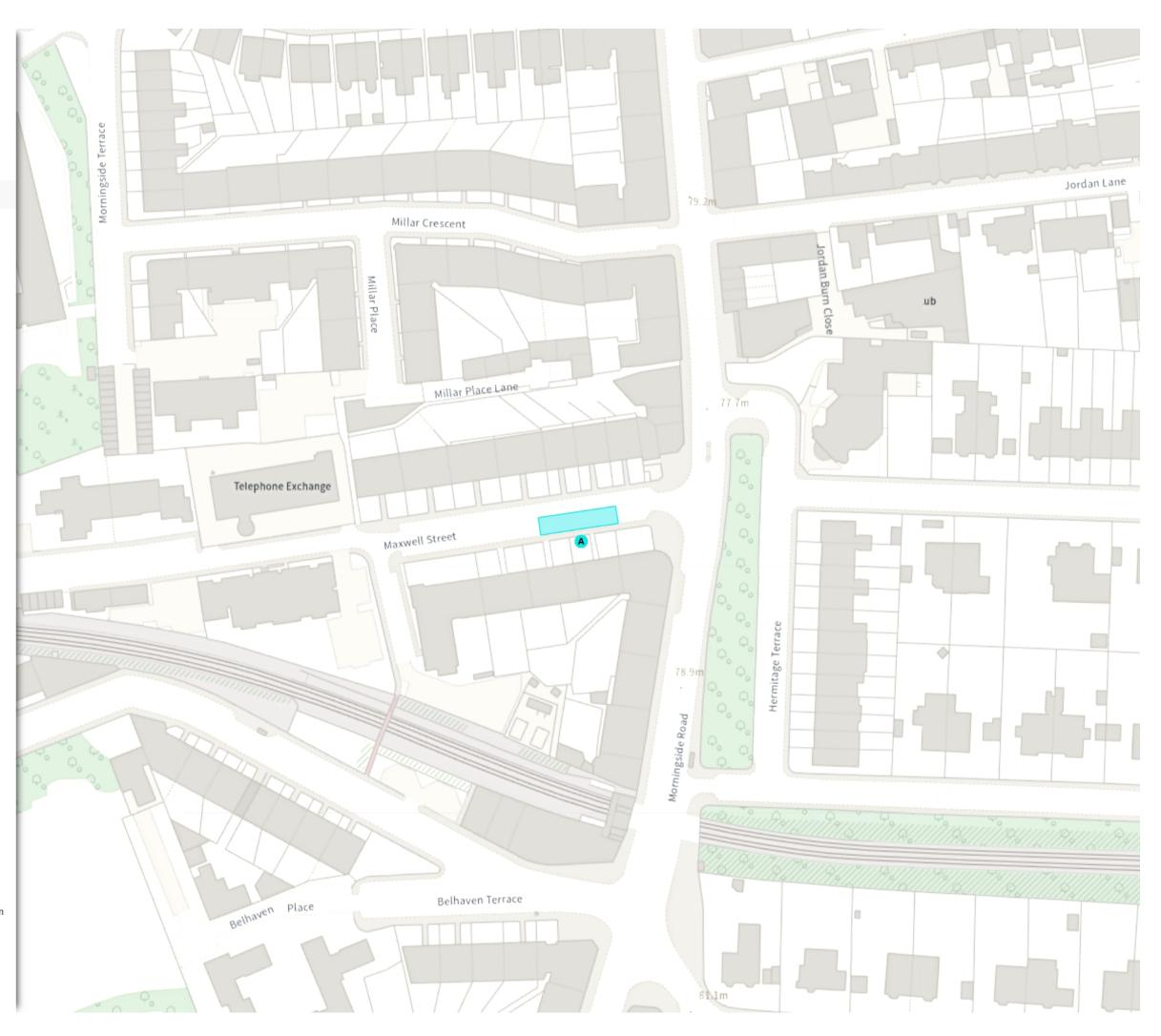
🕒 Map 13 of 13 🏥 Made 26/05/25

#### MODIFIED

Electric vehicle recharging point

<mark>⊘ 4</mark>h

🔺 At all times





#### NW 324302.014, 671189.994 SE 324686.704, 670841.99