

Notice of Road Closures and Parking Restrictions

Friday 23rd, Saturday 24th & Sunday 25th May 2025

To the residents and businesses of Edinburgh & East Lothian,

Please find enclosed in this booklet details of all road closures and parking restrictions in your area on Friday 23rd, Saturday 24th & Sunday 25th May 2025.

The event organisers in association with City of Edinburgh Council and East Lothian Council strive to minimise disruption to allow those directly affected to carry on with their daily routine with as little inconvenience as possible.

Please take note of the information provided and do not park within these areas during the times stated. Every effort will be made to keep traffic flowing as freely and smoothly as possible.

Please note Emergency Service vehicles will not be affected by any of the restrictions.

If you would like more information about the road closures and restrictions in your area, please contact the event team on 07742819174.

We would like to take this opportunity to thank you for your co-operation in this matter and apologise for any inconvenience which may be experienced.

Edinburgh Marathon Festival Event Team

This booklet contains details of all road closures and parking restrictions across the Edinburgh Marathon Festival weekend which takes place on 23rd, 24th & 25th May 2025

Please read this information carefully. Hundreds of runners will be taking part raising money for many local and national charities. Please come out and support them as they complete their race.





www.gosfordhouse.co.uk

Contraction edinburgh marathon festival The Route

Zone 3

Portobello High St

Road Closures 05:00 (25/05/25) –12:30 (25/05/25)

Musselburgh

Parking Restrictions 22:00 (24/05/25) –14:30 (25/05/25) Full details on page 14 Special instructions on page 27

Zone 2

Road Closures 06:00 (25/05/25) -12:30 (25/05/25)

Parking Restrictions 22:00 (24/05/25) -12:30 (25/05/25) Full details on page 12-13 Special instructions on page 27

Zone I

Road Closures 17:00 (23/05/25) –12:00 (25/05/25)

Parking Restrictions 17:00 (23/05/25) –12:30 (25/05/25) Full details on page 4–11 Special instructions on page 27

How to use this booklet

Please note that a small number of road closures in Zone I will begin on Friday 23rd May. The areas affected by road closures and parking restrictions have been divided into 8 zones. Please look at the map below and select which zone you live in. The information box relating to that zone will give you a summary of:

- The earliest time for any road closure and parking restriction in that zone.
- The latest time for any road closure and parking restriction in that zone.
- Which page to find full details about road closures and parking restrictions in your zone.

If you live near a zone boundary, please check both zones that affect you. Road Closures means that you will not be able to access and drive on the road stated. Parking restrictions mean that you will not be able to park on the road stated. It does not necessarily mean that the road will be closed.

Zone 8

Road Closures 05:00 (25/05/25) –18:00 (25/05/25)

Parking Restrictions 22:00 (24/05/25) –18:30 (25/05/25) Full details on page 25-26 Special instructions on page 27

Zone 5 Road Closures

05:00 (25/05/25) –18:30 (25/05/25)

Parking Restrictions 22:00 (24/05/25) –18:30 (25/05/25) Full details on page 20 Special instructions on page 27



Zone 7 Road Closures 05:00 (25/05/25) –18:00 (25/05/25) Parking Restrictions 22:00 (24/05/25) –18:30 (25/05/25)

Longniddry

22:00 (24/05/25) –18:30 (25/05/25 Full details on page 24–25 Special instructions on page 27

Zone 6 Road Closures

05:00 (25/05/25) –18:30 (25/05/25)

Parking Restrictions 22:00 (24/05/25) -14:30 (25/05/25) Full details on page 21-23 Special instructions on page 27

Zone 4

Nusselburgh

Road Closures 05:00 (25/05/25) –18:30 (25/05/25)

Parking Restrictions 22:00 (24/05/25) -18:30 (25/05/25) Full details on page 15-19 Special instructions on page 27

REF NO.	ROADS AFFECTED	EXTENT	FROM	то
- I	Holyrood Gait	In its entirety.	17:00	18:00
2	Queen's Drive	In its entirety.	on	on
3	Duke's Walk	In its entirety.	23/05/25	24/05/25
4	Horse Wynd	In its entirety.	& 06:00 on 25/05/25	& 12:30 on 25/05/25
5	Holyrood Park Road	From East Parkside to Duddingston Low Road		
7	Duddingston Low Road	Both sides in its entirety.		
ALT	King's Haugh	In its entirety		l 1:00 on 24/05/25
ALT	King's Meadow	At its junction with Prestonfield Avenue		
ALT	Prestonfield Avenue	From Peffermill Road to Clearburn Road		
ALT	Priestfield Road	At its junction with Prestonfield Avenue	06:00 on	
ALT	Prestonfield Avenue	North layby section at its junctions with Prestonfield Avenue	24/05/25	
ALT	Prestonfield Terrace	At its junction with Prestonfield Avenue		
ALT	Prestonfield Bank	At its junction with Prestonfield Avenue		
ALT	Kilmaurs Terrace	At its junction with Dalkeith Road		
ALT	Priestfield Road	At its junction with Dalkeith Road		
8	Potterrow	In its entirety	17:00	13:00
9	Lothian Street	In its entirety	on	on
10	Teviot Place	In its entirety	24/05/25	25/05/25
11	Chapel Street	In its entirety	05:00	11:00
12	Buccleuch Street	In its entirety	on 25/05/25	on 25/05/25

REF NO.	ROADS AFFECTED	EXTENT	FROM	то
13	Charles Street	In its entirety	17:00 on 24/05/25	l 3:00 on 25/05/25
14	Hope Park Crescent	In its entirety		
15	Nicolson Square	North side only - access to car park south of the square still available	05:00	11:00
16	Bristo Place	In its entirety	on 25/05/25	on 25/05/25
17	Forrest Road	In its entirety		
18	West Nicolson Street	In its entirety		
19	George Square Lane	In its entirety		
21	Crichton Street	In its entirety	17:00 on	13:00 on
22	Marshall Street	In its entirety	24/05/25	25/05/25
23	Lauriston Place	From the extended east kerbline of the entrance to George Heriot's school eastwards to its junction with Forrest Road.		
24	George IV Bridge	In its entirety	06:00 on 25/05/25	11:00 on
25	Lawnmarket	In its entirety		25/05/25
26	Bank Street	In its entirety		
27	North Bank Street	In its entirety		

ZONE I Edinburgh Marathon Festival 2025

REF NO.	ROADS AFFECTED	EXTENT	FROM	то	
28	The Mound	In its entirety	06:00 on 25/05/25		
29	Mound Place	In its entirety			
30	Cockburn Street	In its entirety		l I :00 on 25/05/25	
31	Waverley Bridge	In its entirety			
32	Market Street	In its entirety			
33	Jeffrey Street	In its entirety			
34	Canongate	In its entirety	06:00	12:00	
35	Abbey Strand	In its entirety.	on 25/05/25	on 25/05/25	

REF NO.	ROADS AFFECTED	EXTENT	FROM	то
22	Potterrow	In its entirety		
23	Chapel Street	In its entirety		
24	Buccleuch Street	In its entirety		12:30 on 25/05/25
25	Buccleuch Place	North side in its entirety and south side from number 21 westward for a distance of 40m including the centre parking	22:00 on 24/05/25	
26	Marshall Street	In its entirety	, ,	
27	Nicolson Square	In its entirety		
28	George Square	In its entirety		
29	George Square Lane	In its entirety		
30	Crichton Street	In its entirety		
31	Charles Street	In its entirety		
32	West Crosscauseway	In its entirety		
33	Meadow Lane	In its entirety		
34	Forrest Road	In its entirety		
35	Teviot Place	In its entirety		
36	Hope Park Crescent	In its entirety		
37	Bristo Place	In its entirety	18:30	12:30
38	George IV Bridge	In its entirety	on	on
39	Bank Street	In its entirety	24/5/25	25/5/25
40	North Bank Street	In its entirety		
41	The Mound	In its entirety		
42	South Bridge	In its entirety.		
43	Waverley Bridge	In its entirety		
44	Market Street	In its entirety.		
45	Jeffrey Street	In its entirety.		
46	George Square	South side, north-east corner section between east-west leg and north-south cul-de-sac section (8 P&D bays and I solo M/CS bay).	18:30 on 22/05/25	22:00 on 26/05/25

REF NO.	ROADS AFFECTED	EXTENT	FROM	то
2	Duddingston Road West	Both sides in its entirety.		
ALT	King's Haugh	Both sides in its entirety		
ALT	Peffermill Road	North East side between Prestonfield Avenue and Kings Haugh	a	
ALT	Prestonfield Avenue	North then South East side between Dalkeith Road and Peffermill Road	06:00 on 24/05/25	l I :00 on 24/05/25
ALT	Dalkeith Road	Both sides between Holyrood Park Road and Prestonfield Avenue		
ALT	Holyrood Park Road	East side between Dalkeith Road and Holyrood Park		
3	Canongate	Both sides in its entirety.	22:00 on 24/05/25	l 2:30 on 25/05/25
4	Horse Wynd	Both sides in its entirety.	10.20	10.00
5	Queen's Drive	Both sides in its entirety.	18:30 on	12:30 on
6	Duke's Walk	Both sides in its entirety.	on 23/05/25	25/05/25
7	Holyrood Gait	Both sides in its entirety.		

Additional Suspension Restrictions

REF NO.	ROADS AFFECTED	SUSPENSION	FROM	то
I	West Crosscauseway	Suspend 'one-way' orders to permit two-way traffic.	05:00 on 25/05/25	l I:00 on 25/05/25
2	Nicolson Square	Suspend 'one-way' orders to permit two-way traffic on the south leg. Please change/advise if Nicolson Square is now buses, taxis only.	17:00 on 24/05/25	13:00 on 25/05/25
3	High Street	Suspend 'prohibition of motor vehicles' order between Parliament Square and Cockburn street to allow traffic to use this section.		
4	Ramsay Lane/ Castlehill	Suspend 'prohibition of entry' orders to permit access to and egress from Ramsay Lane via Castlehill.	06:00 on 25/05/25	12:00 on 25/05/25
5	Johnston Terrace	Suspend the eastbound 'buses, taxis and cycles only' order to permit general traffic eastbound.		
6	Victoria Street	Suspend 'one-way' order to permit two-way traffic.		
7	Candlemaker Row	Suspend 'one-way' order to permit two-way traffic.		
8	Meadowbank Avenue	Suspend 'one-way' order to permit two-way traffic.	06:00 on 25/05/25	l 2:30 on 25/05/25
9	Prestonfield Avenue	Suspend bus gate	06:00 on 24/05/25	l I :00 on 24/05/25

Prohibition of Motor Vehicles

REF NO.	ROADS AFFECTED	SUSPENSION	FROM	то	
I	Buccleuch Place	In its entirety (Access for event buses only)	05:00 on 25/05/25		
2	Restalrig Road South	From Restalrig Avenue to Portobello Road (except SFRS vehicles).	06:00 on 25/05/25	l 2:30 on	
3	George Square	In its entirety (excluding resident and chaplaincy access to the West of the Square via Buccleuch Place)	17:00 on 24/05/25	25/05/25	

One Way Roads

REF NO.	ROADS AFFECTED	SUSPENSION	FROM	то
I	Duddingston Road West	Northbound (except for Lothian Bus service no 42) from Peffermill Road to The Causeway (One – Way system southbound).		
ALT	Prestonfield Avenue	South Eastbound between Dalkeith Road and Priestfield Road (One-Way system north westbound)	06:00 on 24/05/25	l I:00 on 24/05/25
ALT	Holyrood Park Road	Westbound between Dalkeith Road and East Parkside (One Way system eastbound access only)		

Banned Turns

REF NO.	ROADS AFFECTED	SUSPENSION	FROM	то
ALT	Prestonfield Avenue	Right on to Dalkeith Road	06:00 on 24/05/25	l I :00 on 24/05/25

REF NO.	ROADS AFFECTED	EXTENT	FROM	то
36	Meadowbank Terrace	In its entirety.	06:00	12:30
37	Parsons Green Terrace	At London Road.	on	on
38	Wolseley Crescent	At London Road.	25/05/25	25/05/25

Parking Restrictions

REF NO.	ROADS AFFECTED	EXTENT	FROM	то
8	Willowbrae Road	Both sides from Portobello Road to Abercorn Road.	22:00 on 24/05/25	12:30 on 25/05/25
9	Meadowbank Terrace	Both sides in its entirety.	22:00 on 24/05/25	12:30 on 25/05/25
10	London Road	Both sides from Meadowbank Terrace to Willowbrae Road.	18:30 on 24/05/25	12:30 on 25/05/25

Suspension of Traffic Regulation Orders

REI NC	I ROADS AFFECTED	EXTENT	FROM	то
I	Meadowbank Avenue	Suspend 'one-way' order to permit two-way traffic.	06:00 on 25/05/25	12:30 on 25/05/25

One Way Roads

REF NO.	ROADS AFFECTED	EXTENT	FROM	то
2	Hanover Street	Southbound between Rose Street and Princes Street (One Way system northbound)	06:00 on 25/05/25	l I :00 on 25/05/25

REF NO.	ROADS AFFECTED	EXTENT	FROM	то
39	Restalrig Road South	From Restalrig Avenue to Portobello Road (except SFRS vehicles).	06:00	12:30
40	Restalrig Avenue	In its entirety.	06:00 on	on
41	Craigentinny Avenue	In its entirety.	25/05/25	25/05/25
42	Fillyside Road	In its entirety.		
43	King's Place	In its entirety.		
44	Craigentinny Road	Both sides between Britwell Crescent and Christiemiller Avenue	08:10 on 25/05/25	09:35 on 25/05/25
45	Seafield Road/ Seafield Road East	From the extended south-eastern kerb line of the vehicular access to Seafield Retail Park, south- eastwards to the extended north- western kerb line of the vehicular access to Seafield Way.	& 10:10 on 25/05/25	& 11:30 on 25/05/25

REF NO.	ROADS AFFECTED	EXTENT	FROM	то
П	Restalrig Road South	Both sides from Restalrig Avenue to Portobello Road.		
12	Restalrig Avenue	Both sides in its entirety.		
13	Craigentinny Avenue	Both sides in its entirety.		
14	Fillyside Road	Both sides in its entirety.		
15	Seafield Road East	Both sides, from the extended south-eastern kerbline of Fillyside Road, south-eastwards to the northern kerbline of Seafield Road East Service Road.	22:00 on 24/05/25	l 2:30 on 25/05/25
16	Portobello Road	South side from Willowbrae Road to Piershill Lane.	27/03/23	23/03/23
17	King's Place	Both sides in its entirety.		
20	Stretch of B6415 including Seafield Terrace and Eastfield	From Musselburgh Road to Edinburgh Road In its entirety.		
21	A199	From Eastfield Road to Edinburgh Road		

pre				
REF NO.	ROADS AFFECTED	EXTENT	FROM	то
I	A199 Edinburgh Road	From its boundaries with the City of Edinburgh Council to its junction with New Street.		
2	New Street	Between Edinburgh Road and the unnamed entrance to No. 204 New Street AND Between Links View and Eskside West.	05:00 on	12.20
3	Promenade	In its entirety.	25/05/25	13:30
4	Links View	In its entirety.		on 25/05/25
5	New Street	From its junction with Links View to its junction with Eskside West.		23,03,23
6	Eskside West	In its entirety.		
7	Shorthope Street	In its entirety.		
8	Millhill Car Park	In its entirety.	22:00 on 24/05/25	
9	Eskside East	Between the River Esk footbridge to Shorthope Street, Including Millhill Car Park AND Between its junction at James Street and Goosegreen Crescent		l 3:30 on
10	James Street	In its entirety.		25/05/25
	Goosegreen Crescent	In its entirety.		
12	Balcarres Road	In its entirety.		
13	Millhill	Eastbound carriageway, From Shorthope Street to James Street, including Millhill Car Park, and From Balcarres Road to Linkfield Road.	05:00 on	
14	Linkfield Road	In its entirety.	25/05/25	
15	Ravensheugh Road (B1348)	In its entirety.		18:30
16	Unnamed stretch of B1348 at Prestongrange	From Ravensheugh Road to Prestonpans High Street.		on 25/05/25
17	Prestonpans High Street (B1348)	In its entirety.		
18	Unnamed stretch of B1348 at Cockenzie Power Station	From Prestonpans High Street to Edinburgh Road (Cockenzie).		

REF NO.	ROADS AFFECTED	EXTENT	FROM	то
19	Edinburgh Road, Cockenzie (B1348)	From its junction with the B1348 at Cockenzie Power Station to East Lorimer Place.		
20	Edinburgh Road, Cockenzie (B1348)	From East Lorimer Place to Gosford Road, eastbound only.		
21	Gosford Road	Eastbound in its entirety.		
22	Cockenzie High Street	In its entirety.		
23	Elcho Place	In its entirety.		10.00
24	Wemyss Place	In its entirety.		18:00 on
25	Viewforth	In its entirety.		25/05/25
26	Seton Place	In its entirety.		
27	Links Road (B1348)	Eastbound carriageway between Seton Place and Seton Sands Holiday park entrance		
28	B1348 (Coast Road)	Both Carriageways from east of the entrance to Seton Sands Holiday Park to Lyars Road (A198).		
29	A198	Both Carriageways from the junction with B1348 (Coast Road) to the access with Greencraig.	05:00 on 25/05/25	15:30 hrs on 25/05/25
30	Unnamed entrance west of New Street	In its entirety.		
31	Harbour Road	At its junction with New Street.		
32	Bush Street	At its junction with Promenade.		
33	Caird's Row	At its junction with Promenade.		
34	Beach Lane	At its junction with Promenade.		
35	Links Avenue	At its junction with Promenade.		
36	Links Street	At its junction with Promenade.		14:00
37	Gracefield Carpark	At its entrance/exit onto New Street.		on 25/05/25
38	Downie Place	In its entirety.		
39	Ladywell	In its entirety.		
40	Eskdale Mews	In its entirety.		
41	Mountjoy Terrace/ Mountjoy Court	In its entirety.		
42	Goose Green Road	At its junction with Goose Green Crescent.		

REF NO.	ROADS AFFECTED	EXTENT	FROM	то
43	Old Course Gate	At its junction with Balcarres Road.		
44	Goose Green Court	At its installer with Course Course	05:00	14:00
45	Goose Green Avenue	At its junction with Goose Green Crescent.	on 25/05/25	on 25/05/25
46	Goose Green Place	Crescent.	20,00,20	,,
47	High Street	Between Linkfield Road and Newbigging.		
48	Beulah	In its entirety.		
49	Unnamed Entrance off Linkfield Road	At its junction with Linkfield Road, 25m to the west of the westernmost access to Linkfield Court.		
50	Linkfield Court	In its entirety.		
51	Windsor Gardens	In its entirety.		
52	Ashgrove	At its junction with Linkfield Road.		
53	Ashgrove	At its junction with Pinkie Road.		
54	Pinkie Road Service Road	At its junction with Pinkie Road (Access and Egress to Residents and Permit Holders Only).	05:00	18:30
55	Pinkie Terrace	At its junction with Pinkie Road (Access and Egress to Residents and Permit Holders Only).	on 25/05/25	on 25/05/25
56	Edenhall Road	At its junction with Pinkie Road (Access and Egress to Residents and Permit Holders Only).		
57	Park Lane	At its junction with Pinkie Road (Access and Egress to Residents and Permit Holders Only).		
58	Rothesay Place	At its junction with Pinkie Road (Access and Egress to Residents and Permit Holders Only).		
59	Grove Street	At its junction with Pinkie Road (Access and Egress to Residents and Permit Holders Only).		
60	Lower Pinkie Road	At its junction with Pinkie Road (Access and Egress to Residents and Permit Holders Only).		
61	Moray Way	At its junction with Pinkie Road (Access and Egress to Residents and Permit Holders Only).	05:00 on 25/05/25	05:00 on 25/05/25
62	Wanless Court	At its junction with Pinkie Road (Access and Egress to Residents and Permit Holders Only).	23,03,23	23/03/23

REF NO.	ROADS AFFECTED	EXTENT	FROM	то
63	Macbeth Moir Road	At its junction with Pinkie Road (Access and Egress to Residents and Permit Holders Only).		
64	Windsor Park Drive	At its junction with Linkfield Road (Access and Egress to Residents and Permit Holders Only).	05:00 on 25/05/25	18:30 on 25/05/25
65	Craighall Terrace	In its entirety.		
66	Hope Place	In its entirety.		

Additional Suspension Restrictions

REF NO.	ROADS AFFECTED	EXTENT	FROM	то
I	Newbigging at its junction with High Street	Traffic Signals to be turned off and temporary traffic signals installed.	08:00 on 25/05/25	18:00
2	Shorthope Street	Rescind and reverse the one-way restriction on Shorthope Street to allow egress out of Millhill.	05:00 on 25/05/25	on 28/05/25
3	Links Road (B1348) on the Eastbound carriageway between its junction with Castle Terrace and its junction with Long Craigs	Lane occupation on the Eastbound carriageway to allow delivery of water and waste facilities.	10:00 on 24/05/25	05:00 on 25/05/25
4	High Street	Suspend 'prohibition of motor vehicles' order between Parliament Square and Cockburn street to allow traffic to use this section.	0600 on 25/05/25	1200 on 25/05/25

REF NO.	ROADS AFFECTED	EXTENT	FROM	то
18	Musselburgh Road	North side in its entirety.	22:00 on 24/05/25	12:30 on 25/05/25
19	Joppa Road	Both sides from Joppa Park to Musselburgh Road.	22:00 on 24/05/25	l 2:30 on 25/05/25
I	A199 Edinburgh Road	Both sides from the boundary with the City of Edinburgh Council until the junction with Newhailes Road.	22:00	
2	Harbour Road	Both sides from New Street for 15m.	on	
3	New Street	Both sides from Edinburgh Road to Lochend Road North AND Both sides from Links View to Eskside West.	24/05/25	
4	Promenade		06:00 on 24/05/25	
4	Links View	In its entirety.		14:30
5	Eskside West			on
6	Shorthope Street			25/05/25
7	Millhill Car Park			
8	Eskside East	Both sides between the River Esk footbridge to Shorthope Street, including Millhill Car Park AND Both sides between its junction at James Street and Goosegreen Crescent.	22:00 on 24/05/25	
9	James Street			
10	Goosegreen Crescent	In its entirety.		
- 11	Balcarres Road			
12	Millhill	Both sides from Shorthope Street to James Street including Millhill Car park AND Both sides from Balcarres Road to Linkfield Road.		
13	Newbigging	Both sides in its entirety except for recessed bays.	22:00	18:30
14	Pinkie Road	In its entirety.	on 24/05/25	on 25/05/25
15	Inveresk brae	Both sides from Inveresk Village Road for I20m.	24/05/25	25/05/25
16	High Street	Between Linkfield Road and Newbigging.		
17	Linkfield Road	In its entirety.		

ZONE 5 Edinburgh Marathon Festival 2025

Road Closures

REF NO.	ROADS AFFECTED	EXTENT	FROM	то
I	Unnamed stretch of B1348 at Prestongrange	From Ravensheugh Road to Prestonpans High Street.	05:00	18:30
2	Ravensheugh Road (B1348)	In its entirety.	on 25/05/25	on 25/05/25
3	Hope Place	In its entirety.		
4	Mayville Bank	In its entirety.		
5	Ravensheugh Crescent	In its entirety.	05:00	18:30
6	Unnamed entrance to Drum-Mohr	At its junction with Ravensheugh Road.	on 25/05/25	on 25/05/25
7	Managers Brae	At its entrance to Ravensheugh Road.		
8	Prestongrange Road	At its junction with Prestonpans High Street.	05:00 on	18:00 on
9	Inchview North	In its entirety.	25/05/25	25/05/25

REF NO.	ROADS AFFECTED	EXTENT	FROM	то
I	Ravensheugh Road (B1348)	In its entirety.		
2	Wallyford Park/Ride	In its entirety. To allow for bus movement.		
3	Haddington Road	From the roundabout at B1348/A199 both sides to the roundabout at B1361/A199.	22:00 on	18:30 on
4	South Side Lower Pinkie Road (Service Road)	In its entirety.	24/05/25	25/05/25
5	Unnamed stretch of B1348 at Prestongrange	From Ravensheugh Road to Prestonpans High Street.		
6	North Side Upper Pinkie Road (Service Road)	Between Ashgrove and Windsor Park		

REF NO.	ROADS AFFECTED	EXTENT	FROM	то
I	Prestonpans High Street (B1348)	In its entirety.	05:00 on 25/05/25	18:30 on 25/05/25
2	Unnamed stretch of B1348 at Cockenzie Power Station	From Prestonpans High Street to Edinburgh Road (Cockenzie).	05:00	18:00
3	Edinburgh Road, Cockenzie (B1348)	From its junction with the B1348 at Cockenzie Power Station to East Lorimer Place.	on 25/05/25	on 25/05/25
4	Edinburgh Road, Cockenzie (B1348)	From East Lorimer Place to Gosford Road, eastbound only.	05:00 on 25/05/25	18:00
5	Gosford Road	Eastbound in its entirety.	05:00 on 25/05/25	on 25/05/25
6	Cockenzie High Street	In its entirety.		
7	Elcho Place	In its entirety.	05:00	18:00
8	Wemyss Place	In its entirety.	on	on
9	Viewforth	In its entirety.	25/05/25	25/05/25
10	Seton Place	In its entirety.		
П	The Pottery	At its junction with Prestonpans High Street.		
12	Redburn Road North	At its junction with Prestonpans High Street.		
13	Cookies Wynd	In its entirety.		
14	Ormiston Place	In its entirety.		
15	West Seaside	In its entirety.		
16	East Seaside	In its entirety.	05:00	18:00
17	New Street, Prestonpans		on	on
18	Ayres Wynd		25/05/25	25/05/25
19	Harlaw Hill	At its junction with Prestonpans		
20	Pypers Wynd	High Street.		
21	Robertson Avenue			
22	Fowlers Court			
23	Salt Preston Place	In its entirety.		
24	Sir Walter Scott Pend	In its entirety.		

REF	ROADS AFFECTED	EXTENT	FROM	то
NO. 25	Unnamed Road to Boat Enclosure	In its entirety.		
26	Nethershot Road (Appin Drive)	At its junction with Prestonpans High Street.		
27	Whin Park Industrial Estate	At its junction with Edinburgh Road.		
28	West Lorimer Place	At its junction with North Lorimer Place.	05:00	18:00
29	West Harbour Road	At its junction with North Lorimer Place.	on 25/05/25	on 25/05/25
30	West Harbour Road	At its junction with Cockenzie High Street.		
31	East Lorimer Place Lane (to rear of East Lorimer Place Lane)	At its junction with North Lorimer Place.		
32	East Lorimer Place	At its junction with Edinburgh Road.		
33	Park Road	At its junction with Gosford Road (EXIT WESTBOUND ONLY TO BE ALLOWED - LEAVING PORT SETON VIA EAST LORIMER PLACE).		
34	Fishers Road	At its junction with Links Road (EXIT WESTBOUND ONLY TO BE ALLOWED - LEAVING PORT SETON VIA EAST LORIMER PLACE).	05:00 on 25/05/25	l 7:00 on 25/05/25
35	Barga Court			
36	Marshall Street			
37	South Doors			
38	School Lane			
39	New Street			
40	Hares Close	In its entirety.		
41	Gardiner's Close		05.00	17.00
42	Kay Gardens		05:00 on	l 7:00 on
43	Manse Lane		25/05/25	25/05/25
44	Unnamed entrance west of Cope Lane			
45	Cope Lane			
46	The Promenade	At its junction with Links Road.		

REF NO.	ROADS AFFECTED	EXTENT	FROM	то
47	Barracks Street	In its entirety.		
48	Links Court	At its junction with Links Road		
49	Castle Terrace	At its junction with Links Road		
50	School Lane	In its entirety.		
51	New Street	In its entirety.		
52	Hares Close	In its entirety.		
53	Gardiner's Close	In its entirety.		
54	Kay Gardens	In its entirety.		
55	Manse Lane	In its entirety.		
56	Unnamed entrance west of Cope Lane	In its entirety.	05:00 hrs on	17:00 hrs on
57	Cope Lane	In its entirety.	25/05/25	25/05/25
58	The Promenade	At its junction with Links Road.		
59	Barracks Street	In its entirety.		
60	Links Court	At its junction with Links Road (EXIT WESTBOUND ONLY TO BE ALLOWED - LEAVING PORT SETON VIA EAST LORIMER PLACE).		
61	Castle Terrace	At its junction with Links Road (EXIT WESTBOUND ONLY TO BE ALLOWED - LEAVING PORT SETON VIA EAST LORIMER PLACE).		

REF NO.	ROADS AFFECTED	EXTENT	FROM	то
I	Prestonpans High Street (B1348)	In its entirety.		
2	Unnamed stretch of B1348 at Cockenzie Power Station	From Prestonpans High Street to Edinburgh Road (Cockenzie).		
3	Edinburgh Road Cockenzie (B1348)	In its entirety.		
4	North Lorimer Place (B1348)	In its entirety.		
5	Cockenzie High Street	In its entirety.	22:00	18:30
6	East Lorimer Place	Each side in its entirety.	on 24/05/25	on 25/05/25
7	Avenue Road	Both sides from East Lorimer Place to the roundabout at Alder Road.	24/03/23	23/03/23
8	Gosford Road	North side in its entirety.		
9	Elcho Place	In its entirety.		
10	Wemyss Place	In its entirety.		
Ш	Viewforth	In its entirety.		
12	Seton Place	In its entirety.		

ZONE 7 Edinburgh Marathon Festival 2025

REF NO.	ROADS AFFECTED	EXTENT	FROM	то
I	B1348 (Coast Road)	Both Carriageways from east of the entrance to Seton Sands Holiday Park to Lyars Road (A198).	05:00 on 25/05/25	18:00 on 25/05/25
2	Dean Road	Between B1348 (Coast Road) and Kings Avenue.		
3	Long Craigs	At its junction with Links Road (Exit Eastbound only under traffic control as far as Seton Sands Holiday Village)	05:00 on	17:00 on
4	Dean Road	Between B1348 (Coast Road) and Kings Avenue.	25/05/25	25/05/25
5	Lyars Road	Just North of its junction with Gosford Road.		
6	Macbeth Moir Road			
7	King Street	In its entirety from the junction with Pinkie Road. (Access and egress to residents and permit holders only).		
8	Wanless Court			
9	Battlefield Drive/Almond Park		05:00	18:30
10	Ravensheugh Brae		on 25/05/25	on 25/05/25
11	Moray Way and adjoining new roads			
12	Chuckers Row	In its entirety from the junction with A6094. (Access and egress to residents and permit holders only)		
13	Wallyford Park and Ride	In its entirety.	22:00 on 24/05/25	18:30 on 25/05/25
14	Longniddry Bents Car Park I	At its exit onto the Coast Road (B1348).	05:00 on 25/05/25	16:00 on 25/05/25
15	Longniddry Bents Car Park 2	At its exit onto the Coast Road (B1348).	05:00 on 25/05/25	16:00 on 25/05/25
16	Longniddry Bents Car Park 3	At its exit onto the Coast Road (A198).	05:00 on 25/05/25	15:30 on 25/05/25

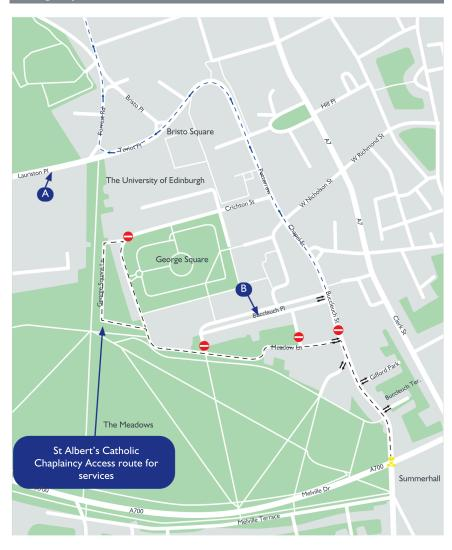
	-			
	ROADS AFFECTED	EXTENT	FROM	то
I	Links Road (B1348)	Both sides from Seton Place to the entrance of Seton Sands Holiday Park.		
2	Long Craigs	In its entirety.		
3	B1348 (Coast Road)	Both sides from the entrance of Seton Sands holiday park to Lyars Road (A198).	22:00 on	18:30 on
4	Fishers Road	In its entirety.	24/05/25	25/05/25
5	Alder Road	Both sides from the roundabout with Avenue Road to Fishergate.		
6	Dean Road	Both sides in its entirety.		

	ROADS AFFECTED	EXTENT	FROM	то
I	Links Road (B1348)	Eastbound carriageway between Seton Place and Seton Sands Holiday park entrance.	05:00 on 25/05/25	18:00 on 25/05/25
2	A198	Both Carriageways from the junction with B1348 (Coast Road) to the access with Greencraig.	05:00 on 25/05/25	15:30 on 25/05/25

	ROADS AFFECTED	EXTENT	FROM	ТО
1	Gosford Road Longniddry	Both sides from Lyars Road for 150m.		18:30 on 25/05/25
2	A198	Both sides from the junction with the B1348 (Coastal Road) to Green Craig.	22:00 on 24/05/25	
3	A6137 (Haddington Place)	Both sides from the junction with Sea Wynd to 20m south of the junction with The Gardens.		
4	A198 High Street, Aberlady	Both sides from the junction with the A6137/Sea Wynd for 20m west.		
5	A199	Both sides of the two entrances into Strawberry Corner Garden Centre.		
6	Salters Road	Both sides from the junction with The Loan for a distance of 100m and on the south east side from the Junction with Albert Place (except the layby between No 24 Salters Road and No 1 Alber Close)		
7	Inchview Road	Both sides from the junction with Salters Road to the Junction with Miners Terrace and the south west side from the junction with Miners Terrace for a distance of 230m and the north east side of the junction with Wemyss Gardens for 10m		

REF NO.	ROADS AFFECTED	EXTENT	FROM	то
8	Miners Terrace	North Side from the junction with Inchview Road for 40m		
9	Wemyss Gardens	From junction with Inchview Road for I 0m		
10	Unnamed road between 23 and 25 Salters Road	From junction with Salters Road for I 0m	22:00 on 24/05/25	18:30 on 25/05/25
11	Inveresk Village Road	From Inveresk Brae to St Michael's Church		
12	A6124	From Inveresk Village Road to Carberry Close		
13	Linkfield Road	On the Westbound Side from the Double Yellow Lines opposite the junction with Millhill extending to 10m west of the entrance to Seton House encompassing the Westbound bus stop AND on the Eastbound side extending to the west 60m from the Eastbound bus stop.	22:00 on 9/05/25	18:00 on 29/05/25

George Square/The Meadows residents and vehicle access



Residents of Meadow Lane, Buccleuch Place, Buccleuch Place Lane and visitors of St Albert's Catholic Chaplaincy can gain access, egress and parking as usual at all times via Meadow Lane using the residents' vehicle pass. These will be distributed by the event organisers ahead of the event.

A Quartermile and Lauriston access and egress available at all times via Tollcross.

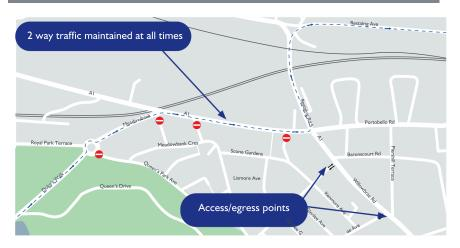
Buccleuch Place:

Access, egress and parking on the South side via Meadow Lane using the residents vehicle pass between:

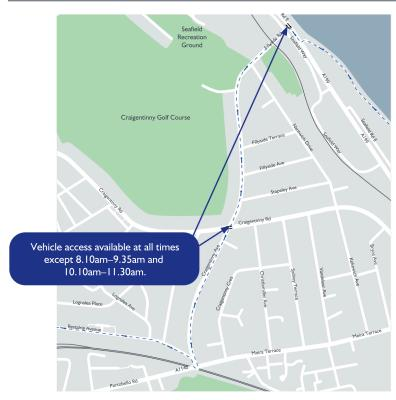
- Saturday 6pm–11pm.
- Sunday 5am- 5pm.

Please see Road Closures for full times of road closures and re-opening times.

Meadowbank residents and vehicle access



Access and egress for roads that join the A1 London Road can still be made via Abercorn Road and Willowbrae Avenue



Vehicle access across Seafield Road/A199 and Craigetinny Road, highlighted in the map above, will be possible at set times.

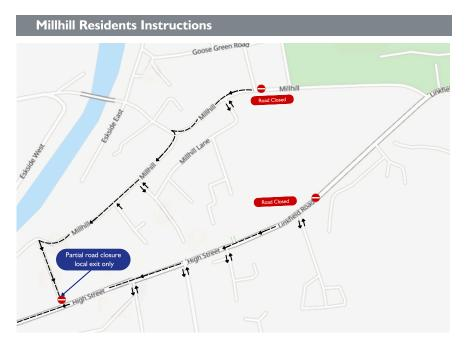
Seafield Road/A199 and Craigentinny Road vehicle access

Ashgrove/Linkfield Road Residents Instructions



Access to Beulah, Woodside Gardens, Windsor Gardens, Linkfield Court and Craighall Terrace via Linkfield Road will only be possible before 08:00 and after 19:30 via Ashgrove. We are unable to allow vehicular traffic on Linkfield Road during the race due to public safety concerns.

If you wish to use your vehicle between 08:00 and 19:30 then please park on Ashgrove and exit via Pinkie Road. You should expect a higher than normal volume of traffic on Pinkie Road so please add extra time to your journey. Please display your Resident Vehicle Pass clearly in your vehicle to park and gain access to Ashgrove throughout the closure period.



Access and egress is maintained in this area however we would ask for those driving alongside the running lane to please take extra care when doing so. There will be runners in the area from 08:30 until 13:30.

Cockenzie/Port Seton residents and vehicle access



In the Cockenzie and Port Seton area there are a number of special measures in place to minimise disruption to traffic.

Vehicle movement along B1348 (Links Road) is maintained westbound between Fishers Road and East Lorimer Place (B) for the duration of the event. There is access to the Links Road Garage (B) until 11:45 when the first runners will be passing. Between 11:45 and 15:30 where runners are on the route in the area, access to the Links Road Garage will be limited but can be provided by race stewards if/when gaps in the runners allow.

East and Westbound traffic is permitted under temporary traffic lights between Long Craigs (C) and Seton Sands Caravan Park (D) for the duration of the day. The B1348 (Links Road) is closed entirely east of the entrance with Seton Sands Caravan Park and between Long Craigs and Fishers Road.

For residents in the Cockenzie High Street area egress from the restricted streets will be permitted up until 10:00 by travelling eastbound along Cockenzie High Street and exiting onto Seton Place. At 10:00 the roads will close to all traffic. Please be aware that the High Street and Harbour will have a parking prohibition from 22:00 on Saturday the 24th. The B1348 will be closed in both directions west of East Lorimer Place (A) and eastbound between Seton Place and East Lorimer Place.



Free Shuttle Service

Total journey time-approximately 20 minutes

This is a free shuttle provided for the use of those living in Port Seton, Cockenzie and Prestonpans. Please wait at any bus stop on the route map above and the bus will take you to the connection point at Bankton Terrace, Prestonpans where you will be able to use the Lothian Bus network to travel to your desired location.

This service will start at 05:30 and will continue at approximately 15 minute intervals until 19:30 or when Lothian Buses normal services resume.



We hope that these arrangements are useful to you and apologise in advance for the inconvenience caused. Please do support the runners as they complete the distance, many of whom are raising money for local and national charities. Thank you.